AIRSPACE CO-ORDINATION NOTICE

Safety and Airspace Regulation Group

ACN Reference: Version: Date: Date of Original

AR-2024-942 2.0 02/04/2024 27/02/2024



Aerial Survey Comms Network Testing Bulbarrow Hill 2Excel

CAT Z

Subject to NOTAM: No	
Date(s) of activity/Validity:	Times - ALL TIMES UTC
2 Apr 24 – 31 Dec 24	0800-1700z
Vertical Limits:	Allocated Mode 3A (SSR):

1500ft AGL – FL100 Tactically Issued by ATC

Aircraft Details: NDS Approved:

Type: PA31 Navajo
Callsign: BROxx

Event Sponsor(s): Aircraft Operator(s):

2Excel Aviation
Hangar 3
Doncaster Airport
DN9 3GE
01302230486

2Excel Aviation
Hangar 3
Doncaster Airport
DN9 3GE
01302230486

ops@2excel.uk ops@2excel.uk

ATS Units/ Controlling Agencies:

Boscombe	01980 663246
Bournemouth	01202 364150
Bristol	01275 473714
Cardiff	01446 712562
Exeter	01392 354918
Plymouth Mil	01752 557808
Southampton	023 8062 5875
Swanwick ACC via Watch Asst	01489 612420
Swanwick Mil West	01489 612417
Yeovilton	01935 455243

Airspace Reservations:

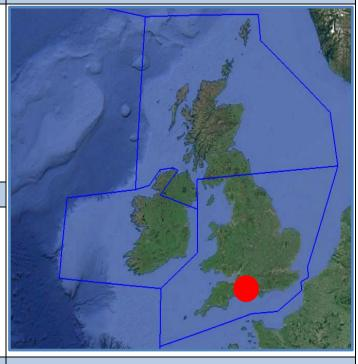
D012, D013, D014, D017 01752 557550 D021, D023, D026, D031 01752 557550 D122 Complex 01980 663246 D123/124/125/126 01980 674710

D122 Complex	01980 663246
D123/124/125/126	01980 674710

Departure/Destination Aerodrome(s)

EGBK / EGCN / EGNJ / EGNR / EGTE / EGHQ

Geographical Limits:



ACN Issued by:

AU3

SECTION 1: CO-ORDINATION ARRANGEMENTS (GENERAL)

- 1. The pilot/operator is requested to telephone the ATC authorities on the cover prior to departure in order to notify or update the sortie details including area(s) of operation and planned levels (quoting the ACN Reference). A minimum of 24 hours' notice should be given unless specified in Section 2.
- 2. There may be other aircraft and/or activities outside Controlled/Regulated Airspace unknown to ATC.
- 3. The carriage and operation of a serviceable transponder (including Mode 'C') has been specified.
- 4. The pilot will be responsible for obtaining all necessary ATC clearances and for maintaining R/T contact with appropriate ATC authorities.
- 5. The pilot/operator will be responsible for obtaining prior clearances to enter any UK Danger Areas affected by the flight profile from the appropriate Range Control Authority unless this is specifically detailed in Section 2.
- 6. Other Unusual Aerial Activities (UAAs) may be notified to the CAA Safety and Airspace Regulation Group (SARG) and may take place within the airspace encompassed by this flight. The pilot/operator is to ensure that UK Daily NOTAM Nav Warnings are consulted prior to each flight.
- 7. All flights within Controlled Airspace are subject to the requirements of a Flight Plan in accordance with UK AIP ENR1.10. The ACN Reference should be entered into Field 18 of the Flight Plan together with any relevant 'special handling' codes.
- 8. Flight prioritisation and Non-Deviating Status is in accordance with the information specified on the ACN Cover. Such status may be afforded to part or all of the flight see Section 2.
- 9. Availability of an ATS from Plymouth Military, Swanwick Military (78 Sqn) or Western Radar is subject to unit capacity, priorities and limitations of radar and radio coverage. Minimum pre-flight notification as per UK AIP ENR 1.6 unless otherwise specified in Section 2 of this ACN.
- 10. The CAA actively encourages the use of Moving map technology in the planning and flying phases of flights to reduce the risk of airspace infringements.

PUBLICATIONS AND CHANGES

- 11. The activity area may lie within Controlled and Uncontrolled Airspace as well as airspace reserved for military use. Aircrew are to thoroughly familiarise themselves with UK airspace structures and procedures, in particular those laid down within the UK Aeronautical Information Publication (UK AIP), ENR 1.1 and be fully conversant with UK Flight Information Services in accordance with UK CAP 493 (MATS Pt 1).
- 12. The CAA VFR 1:500,000 and 1:250,000 charts and the UK AIP ENR 5 depict some, but not all aviation activity sites and amendments should also be checked. Please refer to http://www.nats-uk.ead-it.com
- 13. This ACN details specific coordination essential to the activity taking place and does not remove the need for aircraft operators to comply with national flight planning and notification procedures. Pilots and ANSPs are required to ensure that all related aviation sites are aware of this planned activity and of subsequent changes not captured within this document.
- 14. The Sponsor or Event Organiser should co-ordinate any changes to this ACN with SARG quoting the ACN Reference at the top of the page.

Airspace Regulation (Utilisation) – AU3

Email: <u>AROps@caa.co.uk</u> Tel: 01293 983880

SECTION 2: CO-ORDINATION ARRANGEMENTS (SPECIFIC)

- 15. This ACN details an aerial survey ivo Bulbarrow Hill.
- 16. The profiles are being flown in support of the development of an air to ground communications network for the emergency services. The orbits can be flown clockwise or anti-clockwise, and within CAS can fly WPT to WPT, however for data comparison the route flown must remain the same each time.
- 17. **Levels.** The required vertical levels are 1500ft AGL, 3000ft AGL, 10000ft AMSL/FL100. The aircraft will need to be flown at 140knots indicated airspeed which is approximately 165 knots true at 10,000ft AMSL.
- 18. **Radials.** Radials from the origin to 80km will be flown at 090°, 210° and 270°.
- 19. The aircraft is able to hold a position for ATM purposes in order to achieve the required routing.
- 20. The sponsor is responsible for obtaining any required permits to fly within UK airspace; this ACN does not constitute approval to fly in UK airspace, but only outlines the coordination process/contacts to facilitate the flight.
- 21. **Notification.** The sponsor is to notify the agencies listed on page one of this ACN no later than 2 hours prior to undertaking the task. In addition, the pilot is to contact the appropriate agencies at least 1 hour prior to departure to confirm final details and ascertain the availability of an Air Traffic Service (ATS).
- 22. **Priority.** This flight has been categorised as CAT Z, (*CAP 493 Section 1, Ch4, Para 10c refers*) and attracts no priority. Subject to the prevailing traffic conditions on the day, there may be level restrictions, or the aircraft may be provided vectors / requested to hold to allow most efficient use of airspace.
- 23. prevailing traffic situation and controller workload. The pilot is responsible for obtaining a clearance to enter controlled airspace prior to penetration.
- 24. **ATS Provision Outside CAS.** The survey area is within the coverage of the following units:

a.	Boscombe	126.700 MHz
b.	Bournemouth	119.480 Mhz
c.	Bristol	125.650 MHz
d.	Cardiff	119.155 MHz
e.	Exeter	128.980 MHz
f.	Southampton	120.230 MHz
g.	Yeovilton	127.350 MHz

- 25. Availability of an ATS from a unit is not guaranteed, is subject to controller availability, unit workload and possible reduced hours of operations. Amendments to the published hours of availability, as listed in the UK AIP ENR 1.6 Para 4.1, AD2 or UK Military AIP, shall be notified via NOTAM.
- 26. **ATS Provision above FL100.** This service is available to all aircraft flying outside Controlled Airspace in the UK FIRs between FL 100 and FL 190, and within active TRAs and is subject to Unit capacity. The Units providing this service together with their boundaries are depicted within the UK AIP on the chart ENR 6-12. ENR 1.6 (4.2) lists their hours of operation, the RTF operating frequency on which this service is normally provided and a telephone number for pre-flight contact. A FPL should be filed and include the following addresses:

- a. EGZYOATT Swanwick Mil (78 Sqn)
- b. EGTTZFZC Western Radar
- 27. Amendments to the published hours of availability, as listed in the UK AIP ENR 1.6 Para 4.2, shall be notified via NOTAM.
- 28. Between the hours of 18:00 to 08:00 (local time) on a weekday, at any time on a weekend or during a UK public holiday, Swanwick Mil (78 Sqn) require at least two weeks prior notice in order to obtain an ATS in support of this task.
- 29. **Air-to-Air Refuelling Areas (AARAs).** For details of the AARAs see the UK AIP ENR 5.2. Activation is by NOTAM, and when active, information can be obtained from Swanwick Mil.
- 30. **Danger Areas (DAs).** Access to any DA is subject to range requirements and access is not guaranteed. The sponsor is to engage with the DA Authority at the earliest opportunity to coordinate access, noting that access may only be possible outside notified operating hours.
- 31. **Non-SSR Gliding Areas.** The sponsor should exercise caution when operating in these areas, as gliders without transponders may be encountered up to FL195. For info see the UK AIP: *ENR 1.1 (Para 1.12), ENR 5.2 (NSGA) and ENR6-63.*
- 32. **Temporary Reserved Areas (TRA).** The sponsor is responsible for complying with the requirements for access to any TRA iaw the UK AIP ENR 1.1 (Para 5.1.5).

SECTION 3

Area of Operation

33. Charts highlighting the area of operation are shown below. These are for illustrative purposes only and not for operational planning.

Chart 1 - 10 Km



Chart 2 - 20 Km

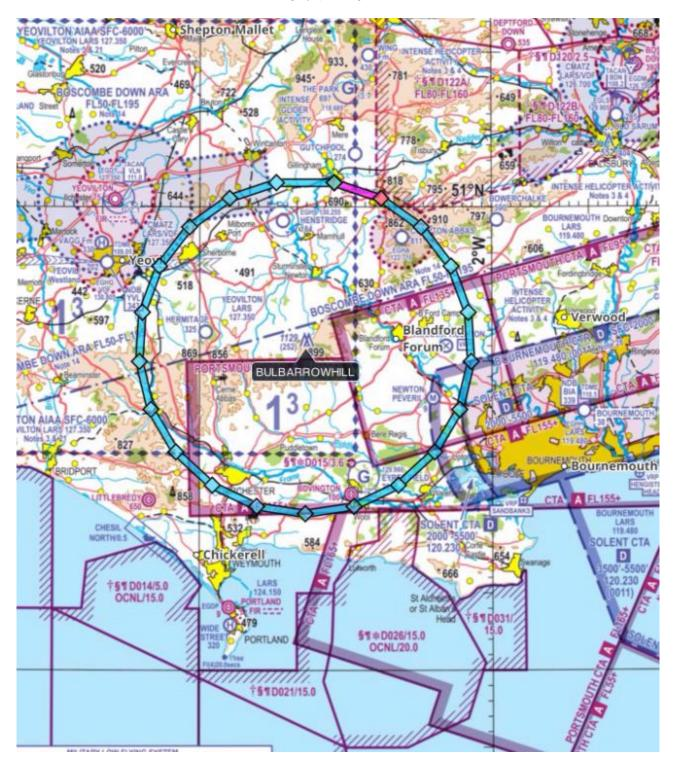


Chart 3 - 30 Km



Chart 4 - 50 Km



Chart 5 - 77 Km

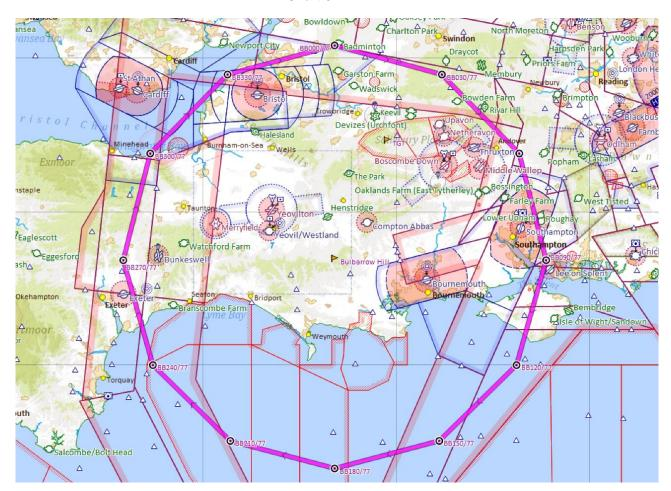


Chart 6 - 090°

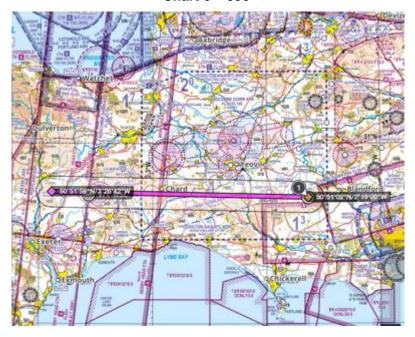


Chart 7 - 210°



Chart 8 - 270°

