AIRSPACE CO-ORDINATION NOTICE		
Safety and Airspace Regulation Group		
ACN Reference: Version:	Date:	Date of Original
2023-06-0183 2.0	15/06/2023	01/06/2023 Civil Aviation Authority
MILITARY PJE		
BOURNEMOUTH AREA		
MILITARY ACTIVITY		
Subject to NOTAM: Yes (by Airspace Regulation)		
Date(s) of activity/Validity:		Times - ALL TIMES UTC
19 <sup>th</sup> – 20 <sup>th</sup> June 2023		16:00 – 23:00
Vertical Limits:		Allocated Mode 3A (SSR):
SFC – 12,000ft AMSL		0033*1
Aircraft Details:   Type: TBN on the Day		NDS Approved:
Callsign: TBN on the Day		Not applicable
Event Sponsor(s):		Aircraft Operator(s):
ADW (Attn: OC B Flight) Para Cell Hamworthy Barracks RM Poole BH15 4NQ <u>BZN-ADW-MDSBFltOC@mod.gov.uk</u>		Ministry of Defence United States Air Force
ATS Units/ Controlling Agencies:		Geographical Limits:
Bournemouth Southampton Swanwick Mil (78 Sqn) – West Info: Swanwick ACC – GS Channel	01202 364150 02380 625875 01489 612417	
Airspace Reservations:		TETH AND I AND A
EG D015 Bovington EG D021 Portland EG D026 Lulworth	01929 403765 01752 557550 01929 404712	
Departure/Destination Aerodrome(s)		ACN Issued by:

<sup>&</sup>lt;sup>1</sup> The Mode A code and associated Mode C pressure-altitude reporting data must be considered unvalidated and unverified. (UK AIP ENR 1.6 Refers).

# SECTION 1: CO-ORDINATION ARRANGEMENTS (GENERAL)

1. The pilot/operator is requested to telephone the ATC authorities on the cover prior to departure in order to notify or update the sortie details including area(s) of operation and planned levels (quoting the ACN Reference). A minimum of 24 hours' notice should be given unless specified in Section 2.

2. There may be other aircraft and/or activities outside Controlled/Regulated Airspace unknown to ATC.

3. The carriage and operation of a serviceable transponder (including Mode 'C') has been specified.

4. The pilot will be responsible for obtaining all necessary ATC clearances and for maintaining R/T contact with appropriate ATC authorities.

5. The pilot/operator will be responsible for obtaining prior clearances to enter any UK Danger Areas affected by the flight profile from the appropriate Range Control Authority unless this is specifically detailed in Section 2.

6. Other Unusual Aerial Activities (UAAs) may be notified to the CAA Safety and Airspace Regulation Group (SARG) and may take place within the airspace encompassed by this flight. The pilot/operator is to ensure that UK Daily NOTAM Nav Warnings are consulted prior to each flight.

7. All flights within Controlled Airspace are subject to the requirements of a Flight Plan in accordance with UK AIP ENR1.10. The ACN Reference should be entered into Field 18 of the Flight Plan together with any relevant 'special handling' codes.

8. Flight prioritisation and Non-Deviating Status is in accordance with the information specified on the ACN Cover. Such status may be afforded to part or all of the flight – see Section 2.

9. Availability of an ATS from Plymouth Military, Swanwick Military (78 Sqn) or Western Radar is subject to unit capacity, priorities and limitations of radar and radio coverage. Minimum pre-flight notification as per UK AIP ENR 1.6 unless otherwise specified in Section 2 of this ACN.

10. The CAA actively encourages the use of Moving map technology in the planning and flying phases of flights to reduce the risk of airspace infringements.

## PUBLICATIONS AND CHANGES

11. The activity area may lie within Controlled and Uncontrolled Airspace as well as airspace reserved for military use. Aircrew are to thoroughly familiarise themselves with UK airspace structures and procedures, in particular those laid down within the UK Aeronautical Information Publication (UK AIP), ENR 1.1 and be fully conversant with UK Flight Information Services in accordance with UK CAP 493 (MATS Pt 1).

12. The CAA VFR 1:500,000 and 1:250,000 charts and the UK AIP ENR 5 depict some, but not all aviation activity sites and amendments should also be checked. Please refer to <u>http://www.nats-uk.ead-it.com</u>

13. This ACN details specific coordination essential to the activity taking place and does not remove the need for aircraft operators to comply with national flight planning and notification procedures. Pilots and ANSPs are required to ensure that all related aviation sites are aware of this planned activity and of subsequent changes not captured within this document.

14. The Sponsor or Event Organiser should co-ordinate any changes to this ACN with SARG quoting the ACN Reference at the top of the page.

Airspace Regulation (Utilisation) – AS3 Email: <u>AROps@caa.co.uk</u> Tel: 01293 983880

### SECTION 2: CO-ORDINATION ARRANGEMENTS (SPECIFIC)

15. This ACN details the drop zones and coordination required to facilitate Military para training activity at three sites in the vicinity of the Bournemouth Airport.

### 16. This ACN is a repeat event of ACN 2022-04-0006.

### 17. Notification.

- a. <u>First Jump of the Day.</u> The sponsor shall contact the Bournemouth ATC at least 1 hour prior to the first estimated departure to confirm if the airport is closed and if open, discuss the planned activity and arrange estimated drop windows based on the requirement to reduce the impact to operations at Bournemouth. In addition, the sponsor is to inform Southampton ATC (if open) about the approx. timings for jumps at Chapel and Poole Drop Zones (DZs).
- b. <u>Subsequent Jumps.</u> The sponsor should contact all open ATC agencies no later than 30 minutes prior to the estimated departure of the aircraft, based on the schedule agreed in principle during the first call of the day to confirm the time to drop is still viable.
- c. Should, following the initial agreement in principle, the ATC discover a potential conflict that would require the schedule to change, they are requested to contact the Sponsor to discuss further options.
- d. Note: The minimum turn around between jumps is 1 hour. The Skyvan takes approx. 30 minutes from notification to go, to being wheels up.
- e. The sponsor is to provide a contact number for the Ops Team to Bournemouth ATC. This number is to be continuously monitored throughout the operating window, regardless if Bournemouth ATC are open or not.
- 18. It is anticipated that 3 to 4 jumps per day will be undertaken.

19. **Drop Duration Timings.** The sponsor is required to calculate the planned time from troop dispatch to the ground and pass this information to the controlling ATC agency, as this will factor in deciding the most appropriate drop time. The max stop time is expected to be approximately 6 minutes; all paratroops (8 per jump) will have comms and the dispatching aircraft will follow the jumpers down, informing ATC when all assets are accounted for on the ground.

20. **Aircraft.** The activity can be conducted from any o the following aircraft types:

- a. Chinook (RW)
- b. Puma (RW)
- c. Skyvan (FW)
- d. Osprey (TR<sup>2</sup>)

21. **NOTAM Action.** The Sponsor, through ADW Ops, is to submit all NOTAM requests to AR Ops, no later than 14:00 UTC the day prior to each drop, via the <u>Portal</u>. Back copies will be sent to both the Sponsor and Bournemouth ATC. NOTAM requests should include the following remark:

### AIRSPACE COORDINATION NOTICE 2023-06-0183 REFERS

22. **Priority.** This flight has been categorised as CAT Z, (*CAP 493 – Section 1, Ch4, Para 10c refers*) and attracts no priority. Subject to the prevailing traffic conditions on the day, there may be level

<sup>&</sup>lt;sup>2</sup> Tilt Rotor.

restrictions, or the aircraft may be provided vectors / requested to hold to allow most efficient use of airspace.

23. **Pressure Datum.** Vertical references in all communications shall be altitude and shall be based on the Bournemouth QNH.

24. **Drop Zones (DZ).** There are three areas that the activity will take place:

- a. Dorset Gliding Club (Eyres Field)
  - i. 504235N 0021310W
  - ii. Elevation 205ft
- b. <u>Chapel Gate Sports Complex</u>
  - i. 504701N 0015149W
  - ii. Elevation 46ft
- c. Poole Camp
  - i. 504307N 0020123W
  - ii. Elevation 65ft

25. The dimensions of the airspace required will depend on the type of jump being conducted, as a guide the anticipated volume will be 12,000ft AMSL and 7nm.

26. When approved by ATC the delivery aircraft shall position in relation to the DZ in use. Prior to releasing parachutists, the pilot shall confirm with ATC approval to commence the jump. After dispatch, the aircraft shall follow the parachutists down and confirm to ATC once all parachutists are on the ground.

27. **Timings**. The drop times are subject to a number of factors including, length of duty period, ATC restrictions and aircraft availability, but are expected to be between 19:00 and 23:00 UTC daily.

28. Access to Controlled Airspace (CAS) & Air Traffic Service (ATS) Provision. Access to CAS is subject to the traffic situation and controller workload. The pilot is responsible for obtaining a clearance to enter controlled airspace prior to penetration.

29. **ATS Provision – Outside CAS.** The event is within the coverage of the following units:

- a. Bournemouth 119.480 MHz
- b. Swanwick Mil West 135.150 MHz

30. Availability of an ATS from a unit is not guaranteed, is subject to controller availability, unit workload and possible reduced hours of operations. Amendments to the published hours of availability, as listed in the UK AIP ENR 1.6 – Para 4.1, AD2 or UK Military AIP, shall be notified via NOTAM.

31. **ATS Provision above FL100.** This service is available to all aircraft flying outside Controlled Airspace in the UK FIRs between FL 100 and FL 190, and within active TRAs and is subject to Unit capacity. The Unit providing this service together with their boundaries are depicted within the UK AIP on the chart ENR 6-12. ENR 1.6 (4.2) lists their hours of operation, the RTF operating frequency on which this service is normally provided and a telephone number for pre-flight contact. A FPL should be filed and include the following addresses:

### a. EGZYOATT Swanwick Mil (78 Sqn)

32. Amendments to the published hours of availability, as listed in the UK AIP ENR 1.6 – Para 4.2, shall be notified via NOTAM.

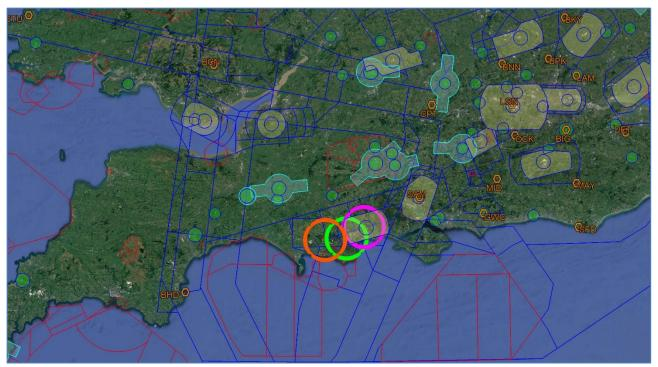
33. Between the hours of 18:00 to 08:00 (local time) on a weekday, at any time on a weekend or during a UK public holiday, Swanwick Mil (78 Sqn) require at least two weeks prior notice in order to obtain an ATS in support of this task.

34. **Danger Areas (DAs).** Access to any DA is subject to range requirements and access is not guaranteed. The sponsor is to engage with the DA Authority at the earliest opportunity to coordinate access, noting that access may only be possible outside notified operating hours.

### **SECTION 3**

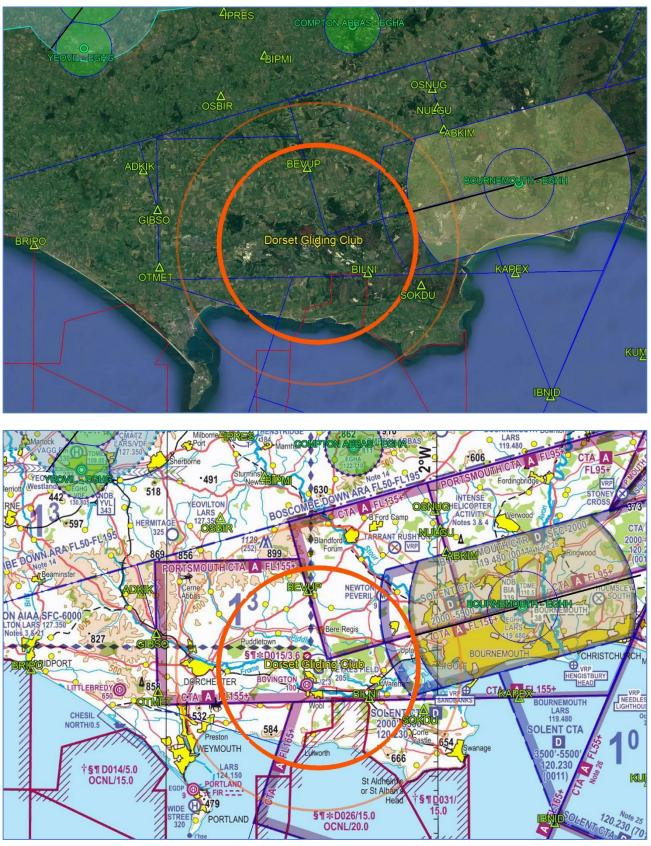
### Area of Operation

35. Charts highlighting the area of operation are shown below. These are for illustrative purposes only and not for operational planning.

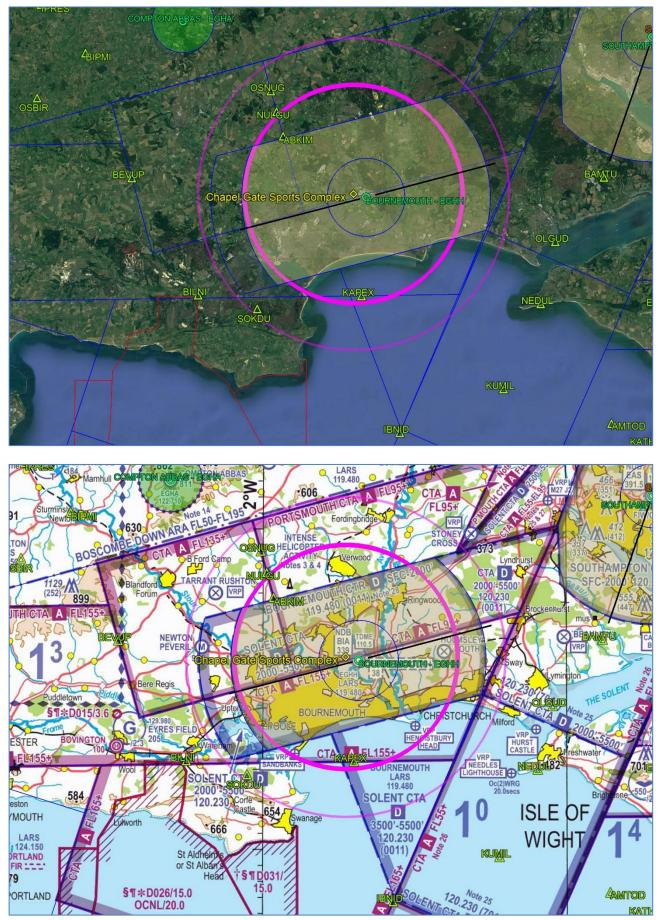


#### Chart 1 – Overview

**Charts 2 & 3 – Dorset Gliding Club** DZ shown at 7nm – with ghost line indicating 10nm



**Charts 4 & 5 – Chapple Gate** DZ shown at 7nm – with ghost line indicating 10nm



**Charts 6 & 7 – Poole Camp** DZ shown at 7nm – with ghost line indicating 10nm

