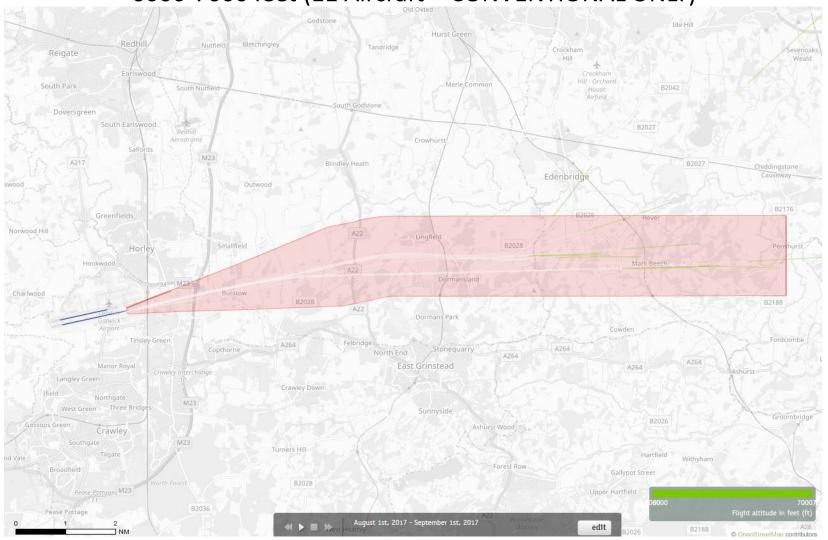
08CLACTON Route 5

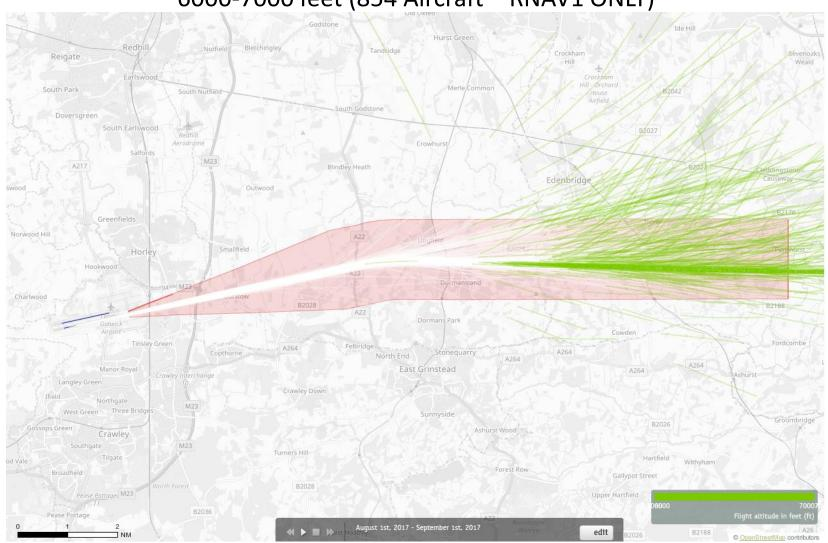
Altitude Bands

6000-7000ft

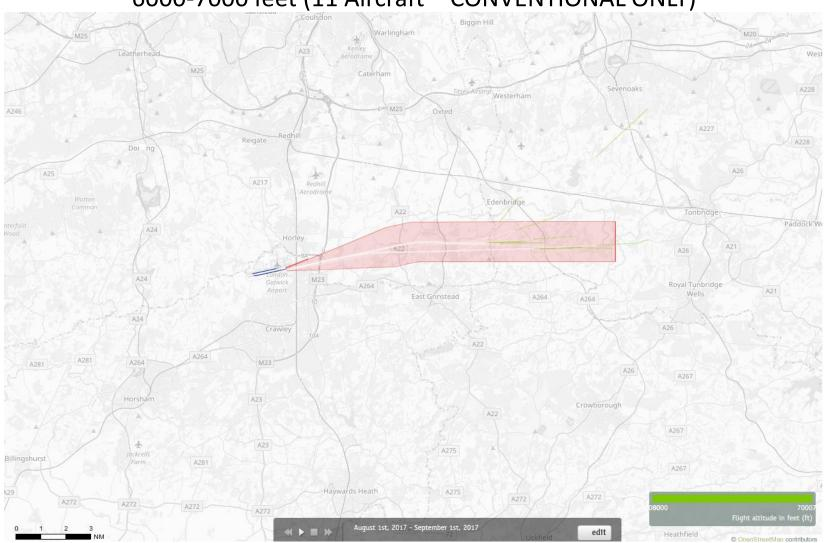
Post RNAV1 - Amendment



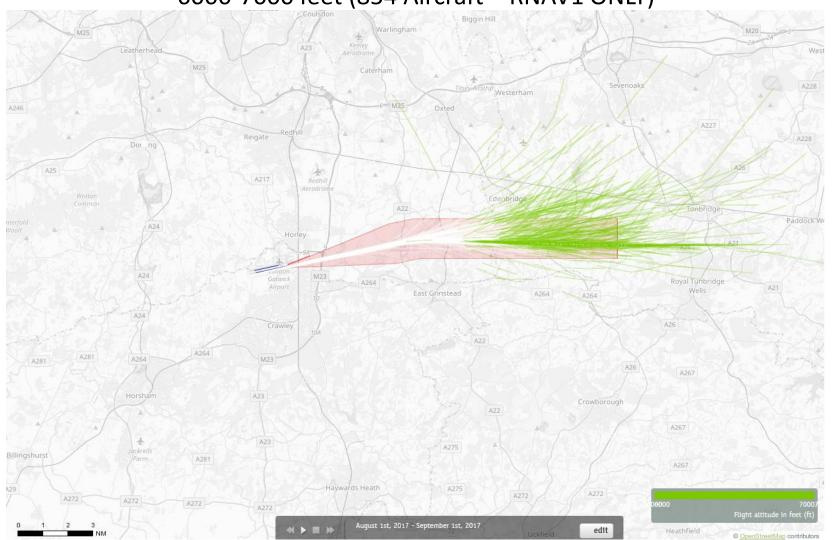
Green plots show the points at which an aircraft was between 6000 and 7000ft altitude.



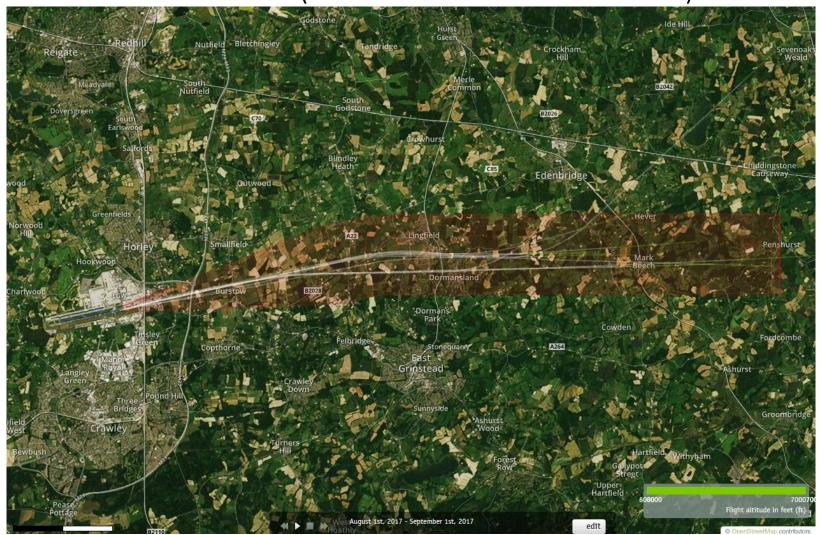
Green plots show the points at which an aircraft was between 6000 and 7000ft altitude.



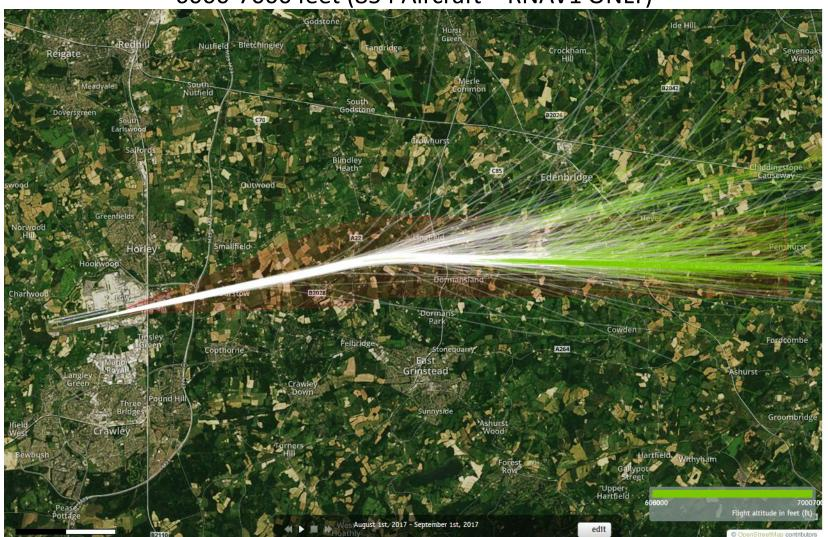
Green plots show the points at which an aircraft was between 6000 and 7000ft altitude.



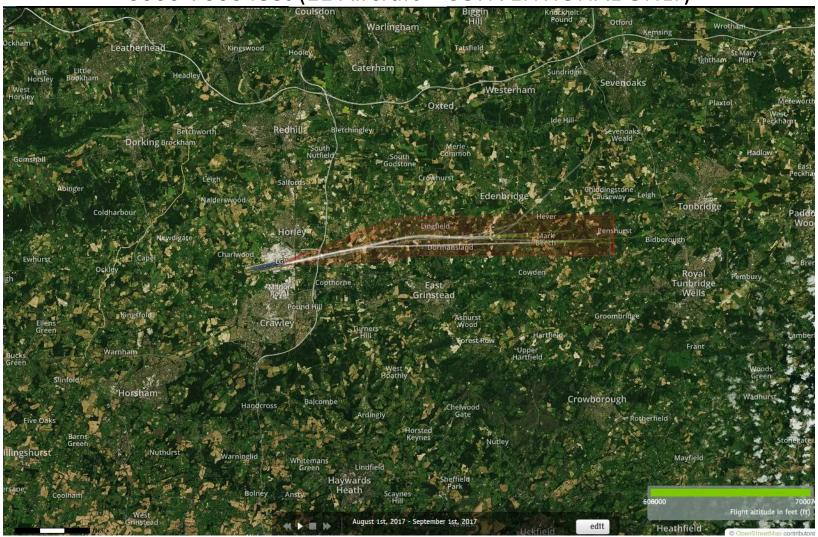
Green plots show the points at which an aircraft was between 6000 and 7000ft altitude.



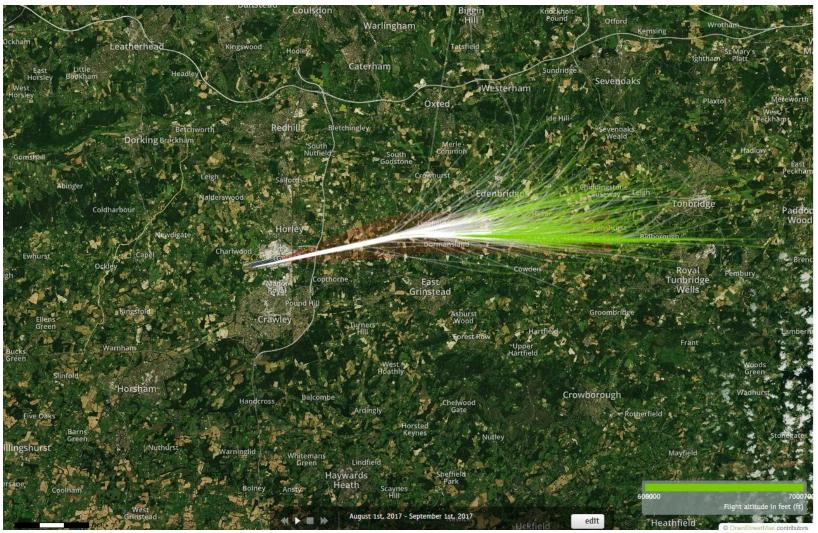
Green plots show the points at which an aircraft was between 6000 and 7000ft altitude.



Green plots show the points at which an aircraft was between 6000 and 7000ft altitude.



Green plots show the points at which an aircraft was between 6000 and 7000ft altitude.



Green plots show the points at which an aircraft was between 6000 and 7000ft altitude.