AIRSPACE CO-ORDINATION NOTICE							
Safety and Airspace Regulation Group							
ACN Reference:	Version:	Date:	Date of Original				
2023-04-0074	1.0	24/03/2023	14/03/2023 Civil Aviation Authority				
ΔFRIΔΙ			SURVEY				
NOTTINGHAM CAT Z							
Subject to NOTAN	I: No						
Date(s) of activity/Validity:			Times - ALL TIMES UTC				
25 th March 2023 – 30 th November 2023			SR - SS				
Vertical Limits:			Allocated Mode 3A (SSR):				
FL130 – FL140			Tactically Issued by ATC				
Aircraft Details:			NDS Approved:				
Type: B200, BE9L Callsign: WKT <i>xx</i>			Not applicable				
Event Sponsor(s):			Aircraft Operator(s):				
Ordnance Survey Flying Unit Gamston Airport Retford Nottinghamshire DN22 0QL 017777 838434 flyingunit@os.uk ATS Units/ Controlling Agencies: Prestwick ACC 01294 655300 Swanwick Mil (78 Sqn) – East 01294 655300 Waddington Radar1 01526 347443 Info: Cranwell Radar 01526 347443			DEA Aviation Gamston Airport Retford Nottinghamshire DN22 OQL 01777 838731 operations@dea.aero Geographical Limits:				
Airspace Reservat	tions:						
	mpton byshire	SI 1221/2022² See Para 24					
Departure/Destina	tion Aerodro	ome(s)	ACN Issued by:				

¹ Located within the Lincolnshire Terminal Air Traffic Control Centre (TATCC) at RAF Coningsby. When calling, ask for transfer to "Waddington Radar".

 $^{^{\}rm 2}$ As amended by Statutory Instrument (SI) 1320/2022 and SI 234/2023.

SECTION 1: CO-ORDINATION ARRANGEMENTS (GENERAL)

1. The pilot/operator is requested to telephone the ATC authorities on the cover prior to departure in order to notify or update the sortie details including area(s) of operation and planned levels (quoting the ACN Reference). A minimum of 24 hours' notice should be given unless specified in Section 2.

2. There may be other aircraft and/or activities outside Controlled/Regulated Airspace unknown to ATC.

3. The carriage and operation of a serviceable transponder (including Mode 'C') has been specified.

4. The pilot will be responsible for obtaining all necessary ATC clearances and for maintaining R/T contact with appropriate ATC authorities.

5. The pilot/operator will be responsible for obtaining prior clearances to enter any UK Danger Areas affected by the flight profile from the appropriate Range Control Authority unless this is specifically detailed in Section 2.

6. Other Unusual Aerial Activities (UAAs) may be notified to the CAA Safety and Airspace Regulation Group (SARG) and may take place within the airspace encompassed by this flight. The pilot/operator is to ensure that UK Daily NOTAM Nav Warnings are consulted prior to each flight.

7. All flights within Controlled Airspace are subject to the requirements of a Flight Plan in accordance with UK AIP ENR1.10. The ACN Reference should be entered into Field 18 of the Flight Plan together with any relevant 'special handling' codes.

8. Flight prioritisation and Non-Deviating Status is in accordance with the information specified on the ACN Cover. Such status may be afforded to part or all of the flight – see Section 2.

9. Availability of an ATS from Plymouth Military, Swanwick Military (78 Sqn) or Western Radar is subject to unit capacity, priorities and limitations of radar and radio coverage. Minimum pre-flight notification as per UK AIP ENR 1.6 unless otherwise specified in Section 2 of this ACN.

10. The CAA actively encourages the use of Moving map technology in the planning and flying phases of flights to reduce the risk of airspace infringements.

PUBLICATIONS AND CHANGES

11. The activity area may lie within Controlled and Uncontrolled Airspace as well as airspace reserved for military use. Aircrew are to thoroughly familiarise themselves with UK airspace structures and procedures, in particular those laid down within the UK Aeronautical Information Publication (UK AIP), ENR 1.1 and be fully conversant with UK Flight Information Services in accordance with UK CAP 493 (MATS Pt 1).

12. The CAA VFR 1:500,000 and 1:250,000 charts and the UK AIP ENR 5 depict some, but not all aviation activity sites and amendments should also be checked. Please refer to <u>http://www.nats-uk.ead-it.com</u>

13. This ACN details specific coordination essential to the activity taking place and does not remove the need for aircraft operators to comply with national flight planning and notification procedures. Pilots and ANSPs are required to ensure that all related aviation sites are aware of this planned activity and of subsequent changes not captured within this document.

14. The Sponsor or Event Organiser should co-ordinate any changes to this ACN with SARG quoting the ACN Reference at the top of the page.

Airspace Regulation (Utilisation) – AS3 Email: <u>AROps@caa.co.uk</u> Tel: 01293 983880

SECTION 2: CO-ORDINATION ARRANGEMENTS (SPECIFIC)

15. This ACN details the flight profiles for an aerial survey across the Nottingham area and consists of three blocks:

a.	NOTT01_23	9 Legs	1h 30m	FL130 (FL140 acceptable)
b.	NOTT02_23	9 Legs	1h 45m	FL130 (FL140 acceptable)
c.	NOTT03_23	9 Legs	2h 00m	FL130

16. **Notification.** The sponsor is to notify the agencies listed on page one of this ACN at least 4 hours prior to departure to confirm final details and availability of an ATS.

17. **Priority.** This flight has been categorised as CAT Z, (*CAP 493 – Section 1, Ch4, Para 10c refers*,) and attracts no priority. Subject to the prevailing traffic conditions on the day, there may be level restrictions, or the aircraft may be provided vectors / requested to hold to allow most efficient use of airspace.

18. Air Traffic Service (ATS) Provision – Controlled Airspace (CAS). Access to controlled airspace is subject to the prevailing traffic situation and controller workload. The pilot is responsible for obtaining a clearance to enter controlled airspace prior to penetration.

19. **ATS Provision – Outside CAS.** The survey area is within the coverage of the following units:

- a. Swanwick Mil East 133.325 MHz
- b. Waddington 119.500 MHz

20. Availability of an ATS from a unit is not guaranteed, is subject to controller availability, unit workload and possible reduced hours of operations. Amendments to the published hours of availability, as listed in the UK AIP ENR 1.6 – Para 4.1, AD2 or UK Military AIP, shall be notified via NOTAM.

21. **ATS Provision above FL100.** This service is available to all aircraft flying outside Controlled Airspace in the UK FIRs between FL 100 and FL 190, and within active TRAs and is subject to Unit capacity. The Unit providing this service together with their boundaries are depicted within the UK AIP on the chart ENR 6-12. ENR 1.6 (4.2) lists their hours of operation, the RTF operating frequency on which this service is normally provided and a telephone number for pre-flight contact. A FPL should be filed and include the following addresses:

a. EGZYOATT Swanwick Mil (78 Sqn)

22. Amendments to the published hours of availability, as listed in the UK AIP ENR 1.6 – Para 4.2, shall be notified via NOTAM.

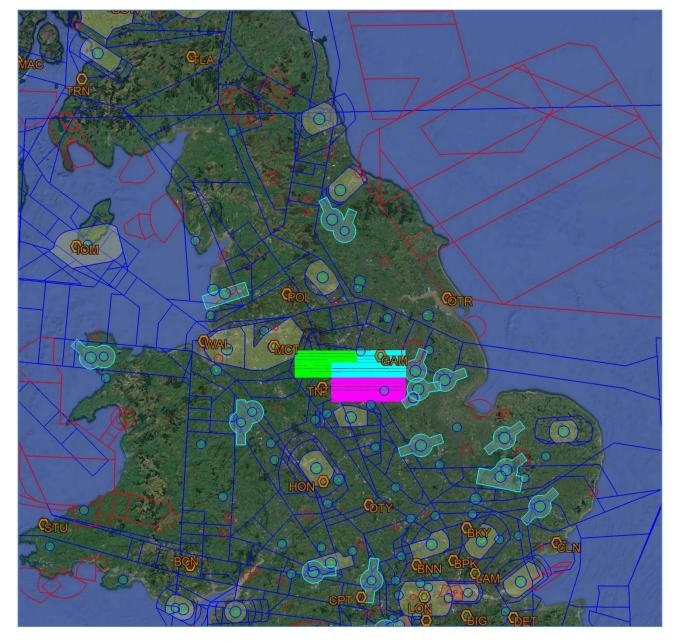
23. Between the hours of 18:00 to 08:00 (local time) on a weekday, at any time on a weekend or during a UK public holiday, Swanwick Mil (78 Sqn) require at least two weeks prior notice in order to obtain an ATS in support of this task.

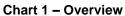
24. **Non-SSR Gliding Areas.** The sponsor should exercise caution when operating in these areas, as gliders without transponders may be encountered up to FL195. For info see the UK AIP: *ENR 1.1* (*Para 1.12*), *ENR 5.2* (*NSGA*) and *ENR6-63*.

SECTION 3

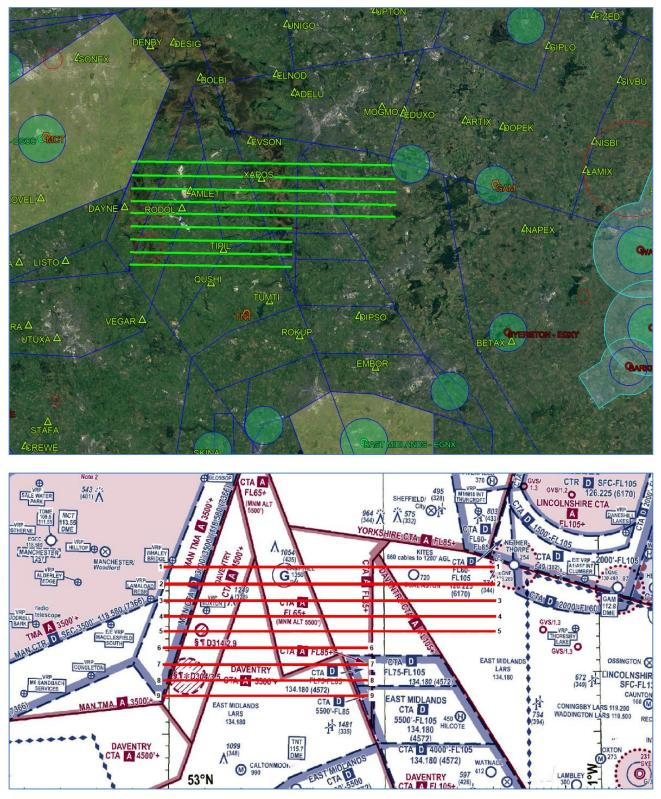
Area of Operation

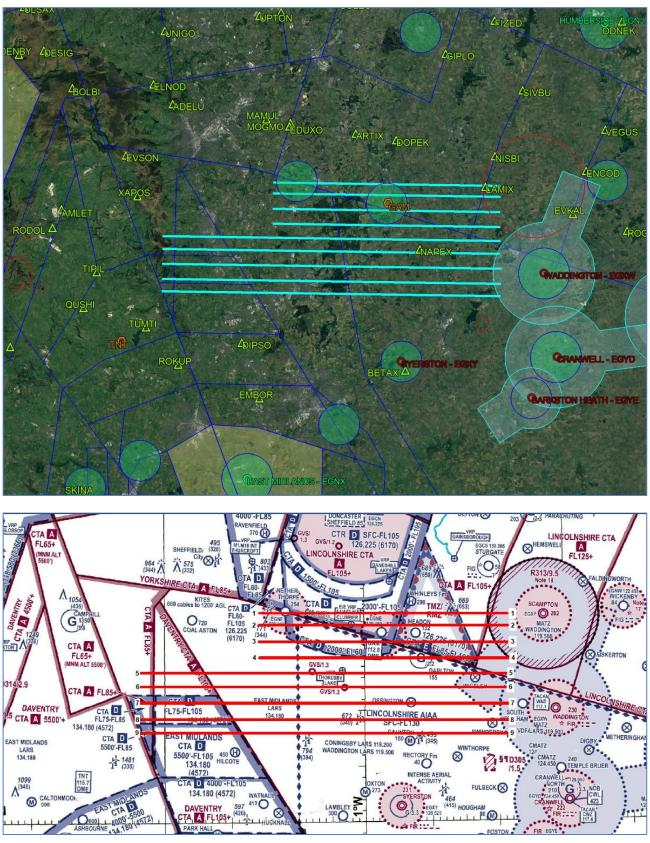
25. Charts highlighting the area of operation are shown below. These are for illustrative purposes only, not for operational planning and does not show a potential 5km procedural turn at the end of each leg.





Charts 2 & 3 – Block 1





Charts 6 & 7 – Block 3

