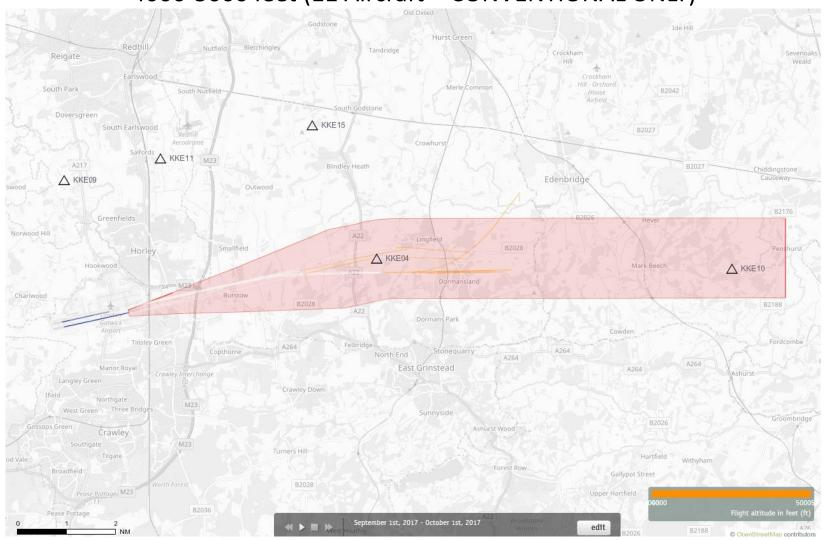
### 08CLACTION Route 5

**Altitude Bands** 

4000-5000ft

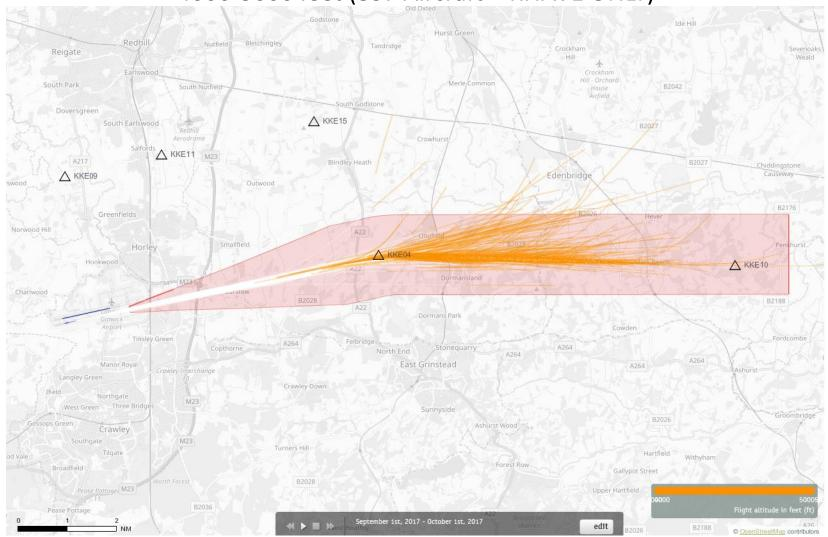
Post RNAV1 - Amendment

#### 08CLN Departures 1<sup>st</sup> – 30<sup>th</sup> September 2017 4000-5000 feet (11 Aircraft – CONVENTIONAL ONLY)



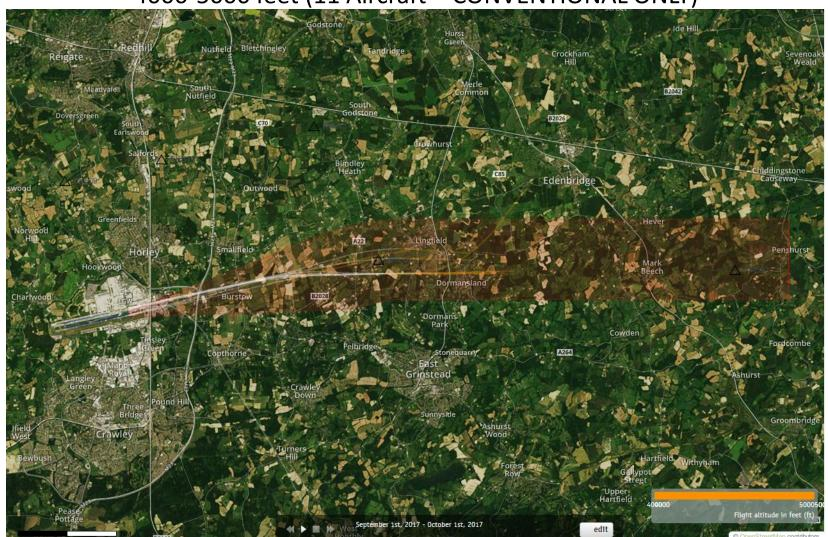
Orange plots show the points at which an aircraft was between 4000 and 5000ft altitude.

# 08CLN Departures 1<sup>st</sup> – 30<sup>th</sup> September 2017 4000-5000 feet (837 Aircraft – RNAV1 ONLY)



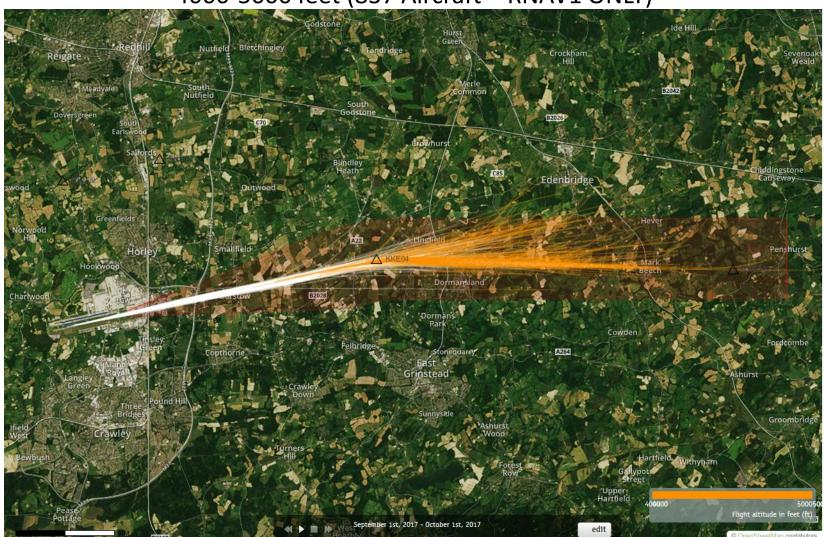
Orange plots show the points at which an aircraft was between 4000 and 5000ft altitude.

#### 08CLN Departures 1<sup>st</sup> – 30<sup>th</sup> September 2017 4000-5000 feet (11 Aircraft – CONVENTIONAL ONLY)



Orange plots show the points at which an aircraft was between 4000 and 5000ft altitude.

# 08CLN Departures 1<sup>st</sup> – 30<sup>th</sup> September 2017 4000-5000 feet (837 Aircraft – RNAV1 ONLY)



Orange plots show the points at which an aircraft was between 4000 and 5000ft altitude.