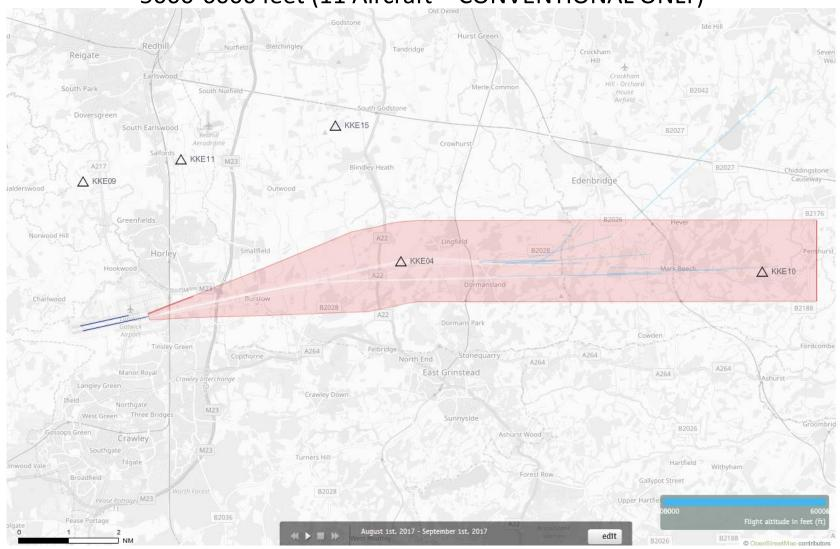
08CLACTON Route 5

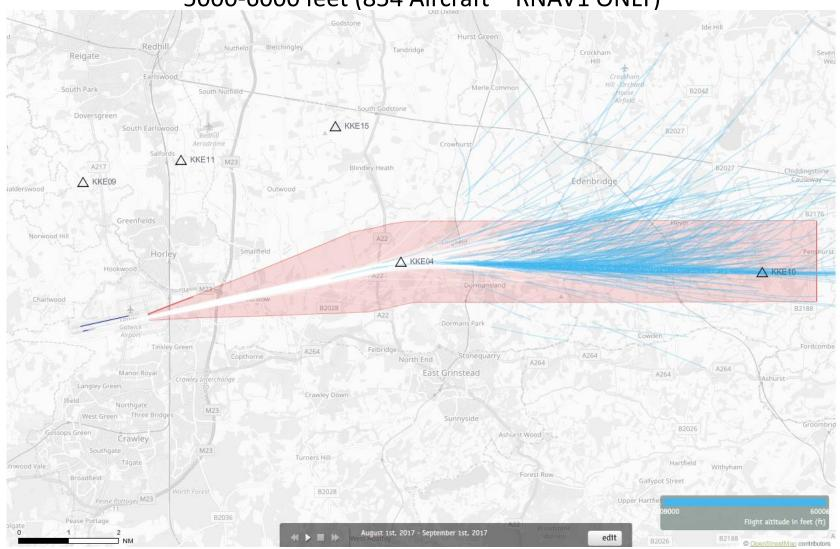
Altitude Bands

5000-6000ft

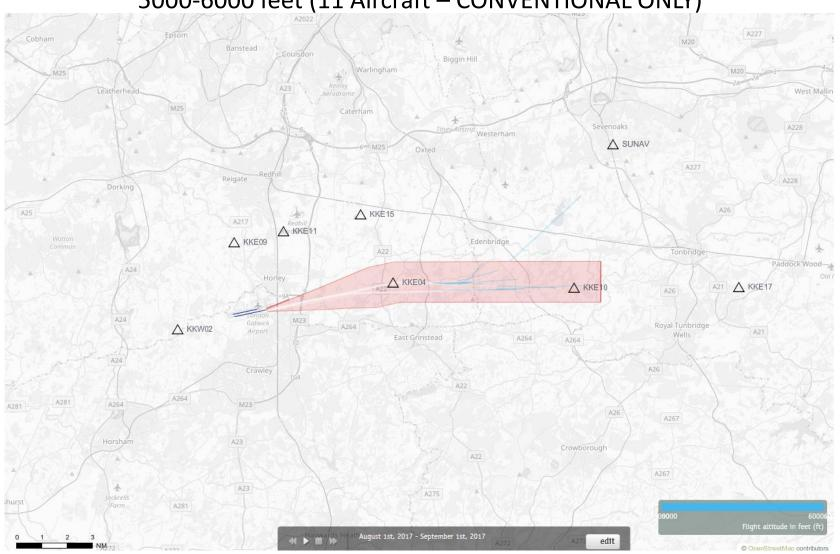
Post RNAV1 - Amendment



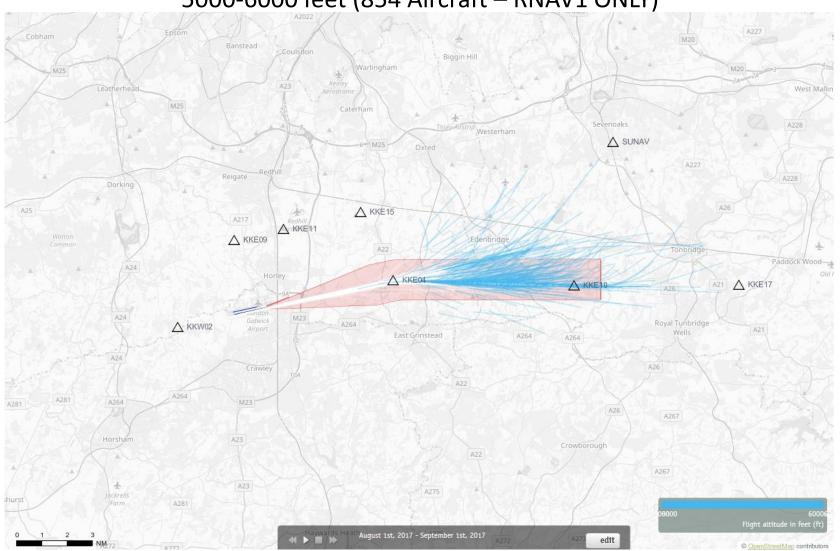
Blue plots show the points at which an aircraft was between 5000 and 6000ft altitude.



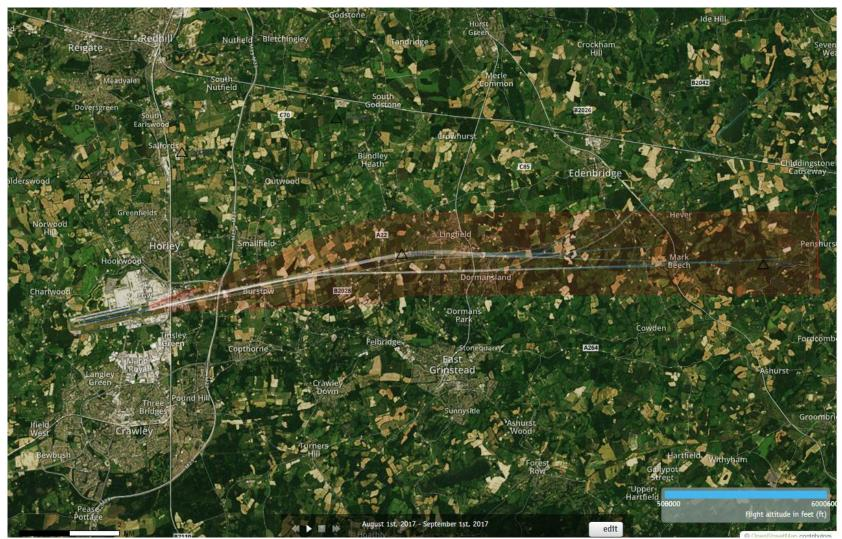
Blue plots show the points at which an aircraft was between 5000 and 6000ft altitude.



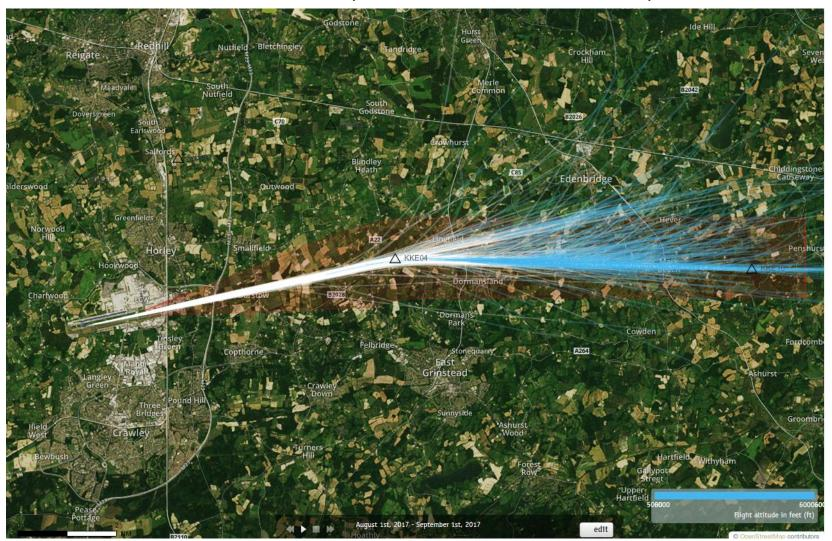
Blue plots show the points at which an aircraft was between 5000 and 6000ft altitude.



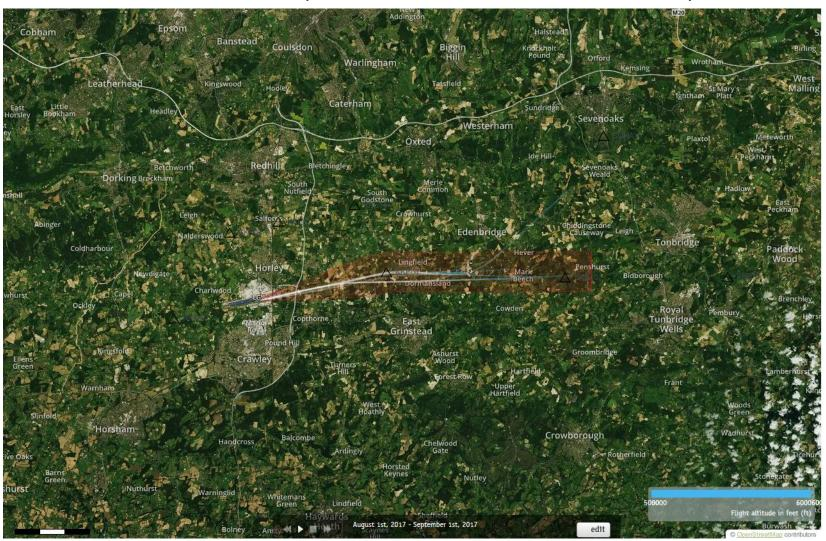
Blue plots show the points at which an aircraft was between 5000 and 6000ft altitude.



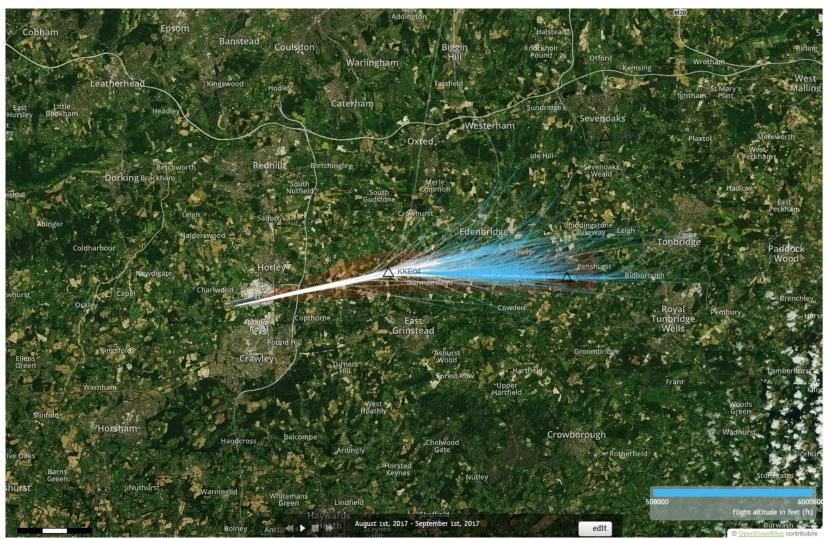
Blue plots show the points at which an aircraft was between 5000 and 6000ft altitude.



Blue plots show the points at which an aircraft was between 5000 and 6000ft altitude.



Blue plots show the points at which an aircraft was between 5000 and 6000ft altitude.



Blue plots show the points at which an aircraft was between 5000 and 6000ft altitude.