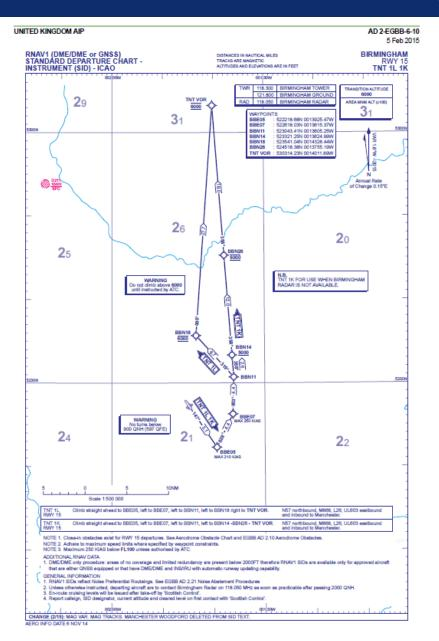
# **Birmingham Airport**

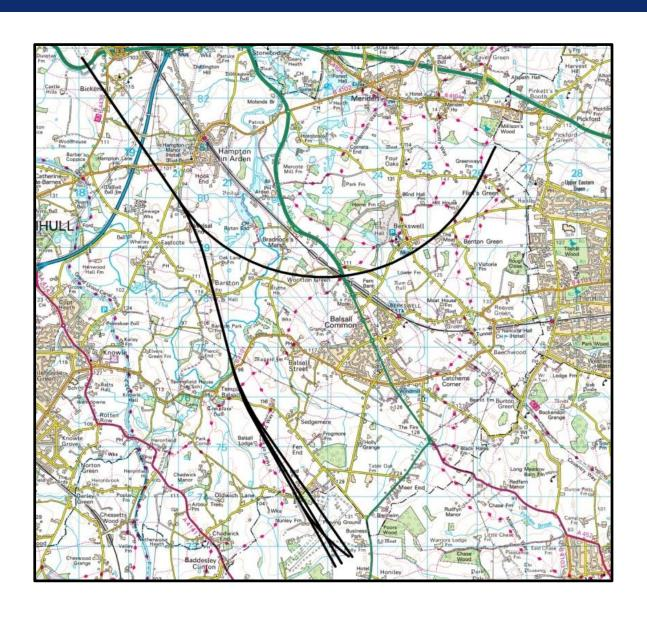
Feasibility Study into increasing the altitude of the Noise **Preferential Routes (NPRs) from** 3000 to 4000 feet **Presented by:** 20th January 2016

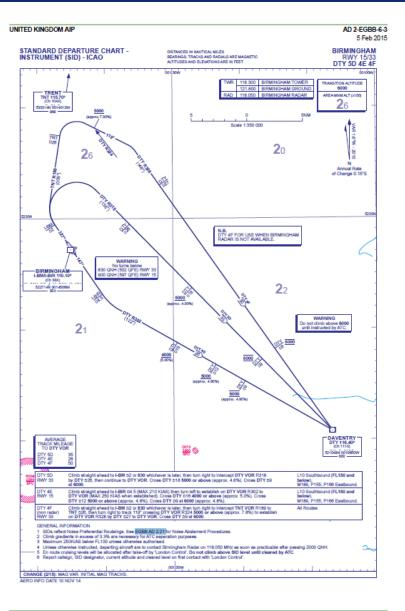
# Agenda

- •What is a Noise Preferential Route?
- Background in to the feasibility study
- Findings of the study / BAL proposals

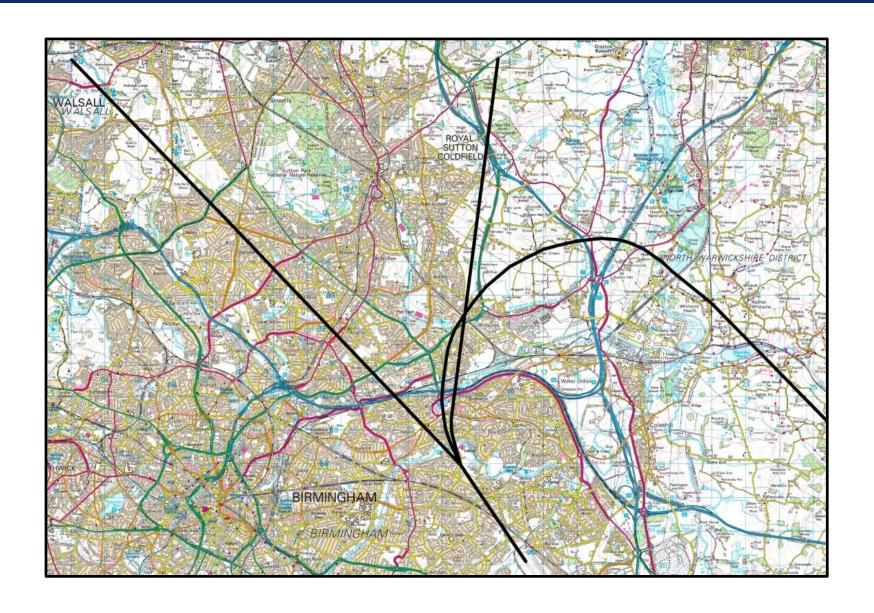
- A Noise Preferential Route is a corridor that is constructed around the Standard Instrument Departure (SID) route
- A SID is a set of instructions used to get an aircraft from the runway and in to en-route network
- SIDs are depicted as a line overlaid onto a map







CIVIL AVIATION AUTHORITY AMDT 2/2015



# **How do Aircraft Fly the SID**

- SIDs are flown by the Aircraft Flight Management System (not the Pilot)
- The SID track is coded by FMS Coding Houses employed by the Airlines

UNITED KINGDOM AIP

AD 2-EGBB-6-14

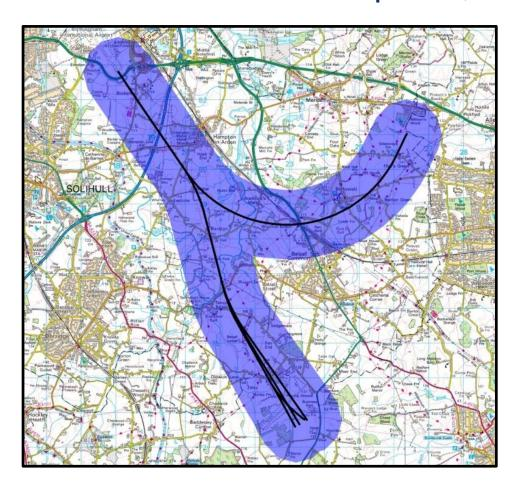
5 Feb 2015

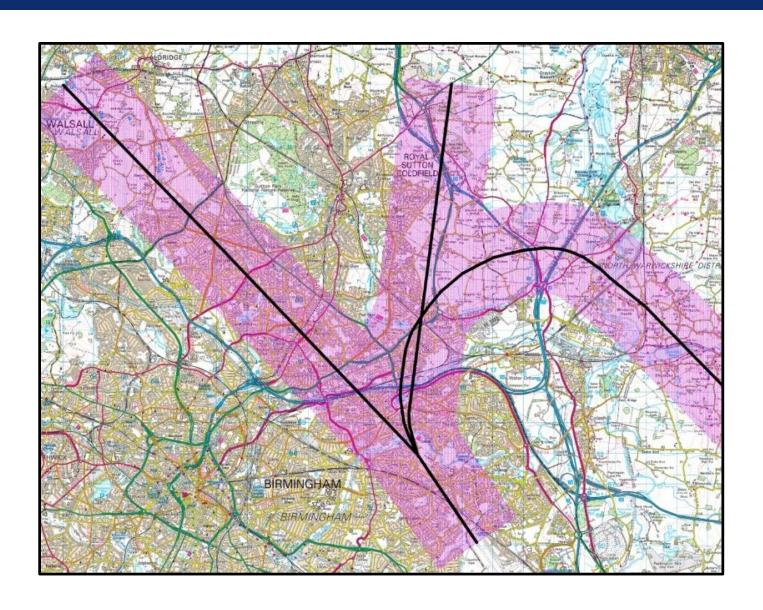
#### **Standard Instrument Departure Coding Tables**

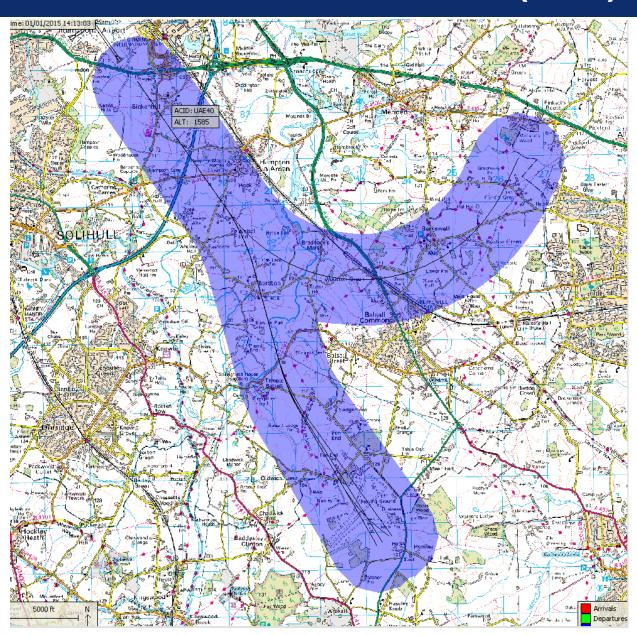
#### Birmingham Runway 15 DTY 1L

Designator	Sequence Number	Path Term- inator	Waypoint Name	Waypoint Co-ordinates	Fly- over	Course/ Track °M (°T)	Magnetic Variation	Distance (NM)	Turn Direction	Level Constraint	Speed Constraint	Navigation Performance
DTY 1L	001	CF	BBS05	522233.81N 0013942.22W	N	147° (145.8°)	-1.8	4.8	LEFT	-	-210	RNAV1
DTY 1L	002	TF	BBE12	521852.78N 0012919.09W	N	122° (120.0°)	-1.8	7.4	-	+4000	-250	RNAV1
DTY 1L	003	TF	BBE16	521652.24N 0012341.05W	N	122° (120.1°)	-1.8	4.0	-	+5000	-250	RNAV1
DTY 1L	004	TF	BBE19	521521.65N 0011927.86W	N	122° (120.2°)	-1.8	3.0	-	6000	-250	RNAV1
DTY 1L	005	TF	DTY	521048.51N 0010649.64W	N	122° (120.3°)	-1.8	9.0	-	6000	-250	RNAV1

 As well as aircraft performance a number of factors influence the aircrafts ability to fly therefore a corridor is constructed around SID and valid up to 3,000 feet







#### Ownership of NPRs

The ownership of NPRs in the UK in operation today falls into three categories:

- a. NPRs at the designated airports
- b. NPRs imposed by local authorities made under Section 106 of the Town and country Planning Act 1990.
- c. NPRs imposed voluntarily by non-designated airports as good practice.

# Questions?

- A feasibility study was requested by the Airspace Change Stakeholder Forum and Castle Bromwich Parish Council
- Birmingham Airports Section 106 Agreement with SMBC also requires the Airport Company to carry out a feasibility study in to increasing the altitude of the NPRs from 3,000 to 4,000 feet
- A live trial was carried out over a 3 month period starting on 1<sup>st</sup> August and ending 31<sup>st</sup> October 2015

- Trial data was gathered using the Airport Noise and Operations Monitoring System (ANOMS)
- The aim of the trial was to determine whether raising the NPR to 4,000 feet would bring a benefit to local communities and to assess any operational impact

Raising the NPR means that aircraft will not be permitted to be taken off their Standard Instrument Departure (SID) route by Air Traffic Control (ATC) until an altitude of 4,000 feet has been achieved

 Raising the ceiling of the NPR will in no way affect an aircrafts performance in respect to its climb rate



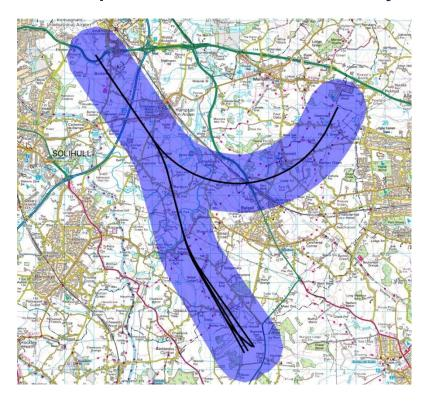
# **Background to Study**

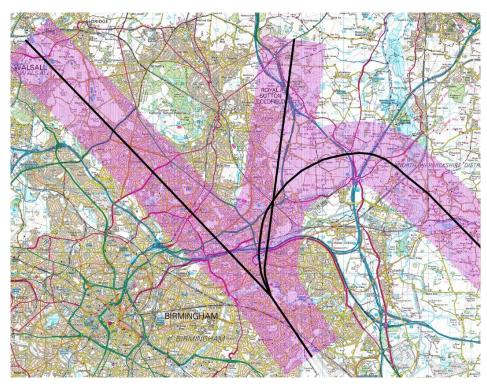
# Questions?

# Findings of the study

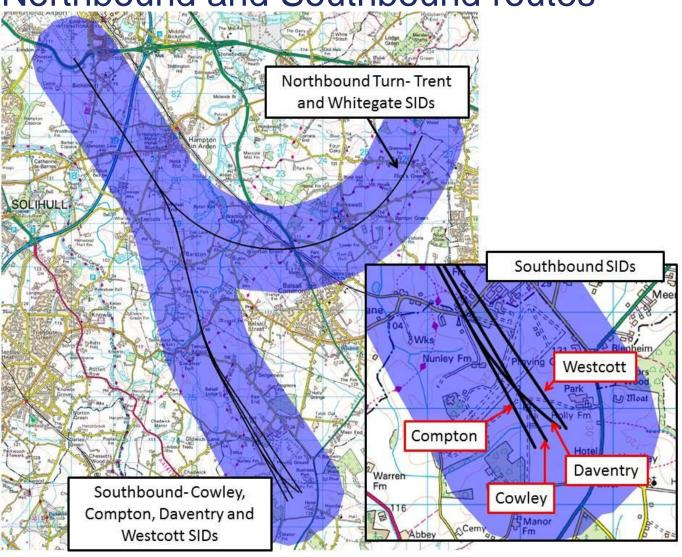
The findings of the study have been split in to two sections:

- Departures from runway 15
- Departures from runway 33



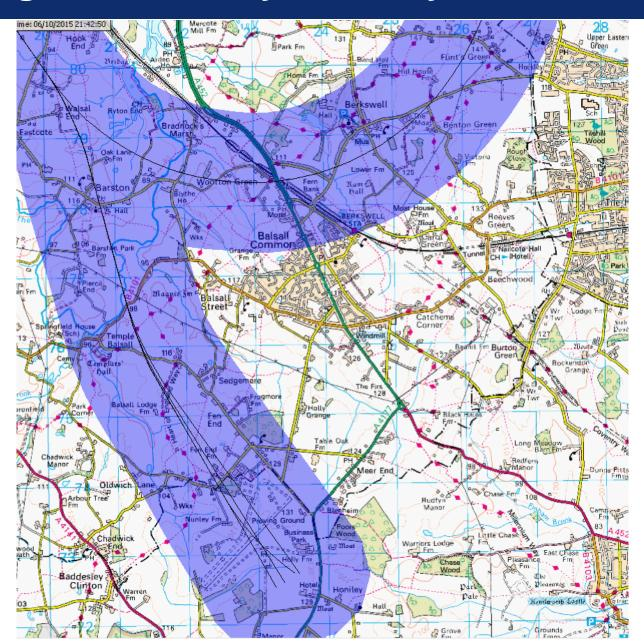


#### Northbound and Southbound routes



## **Southbound Departures**

- Aircraft using these routes are at no point taken off by Birmingham Airport ATC
- BAL was made aware that some aircraft on the Option 6 route are given headings by NATS en-route (London ATC)
- This has resulted in some aircraft flying closer to Balsall Common.



### **Southbound Departures (Option 6)**

 During the trial it was observed that aircraft departed the NPR later, therefore flying further to the south of Balsall Common

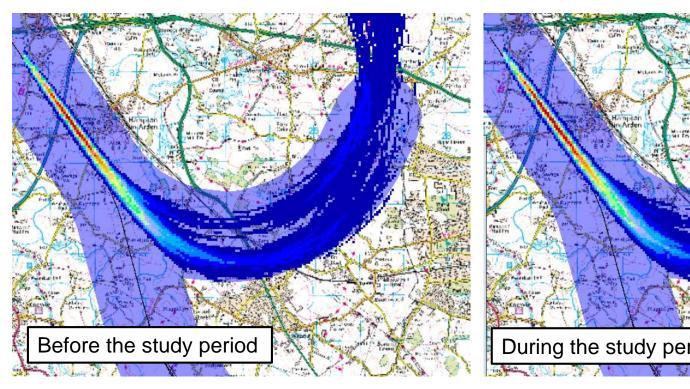
# Overall track-keeping performance for Option 6:

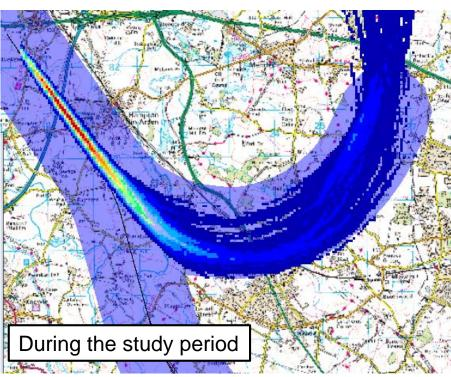
On-track at 4,000 feet	On-track at 3,000 feet			
99%	100%			

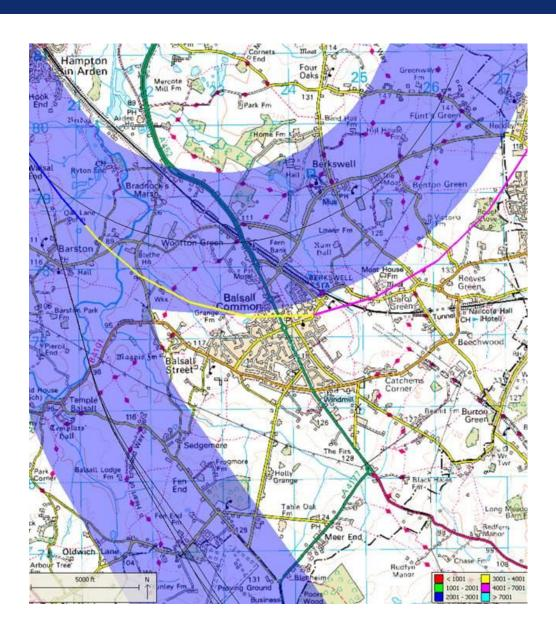
# **BAL** proposals for runway 15- Option 6

 BAL proposes to raise the ceiling of the NPR to 4,000 feet for all departing aircraft from runway 15 using option 6 (subject to CAA approval)

No change in the track over the ground was observed







## Northbound Turn- Track-keeping statistics

Overall track-keeping performance for Option 6:

On-track at 4,000 feet	On-track at 3,000 feet		
87%	98%		

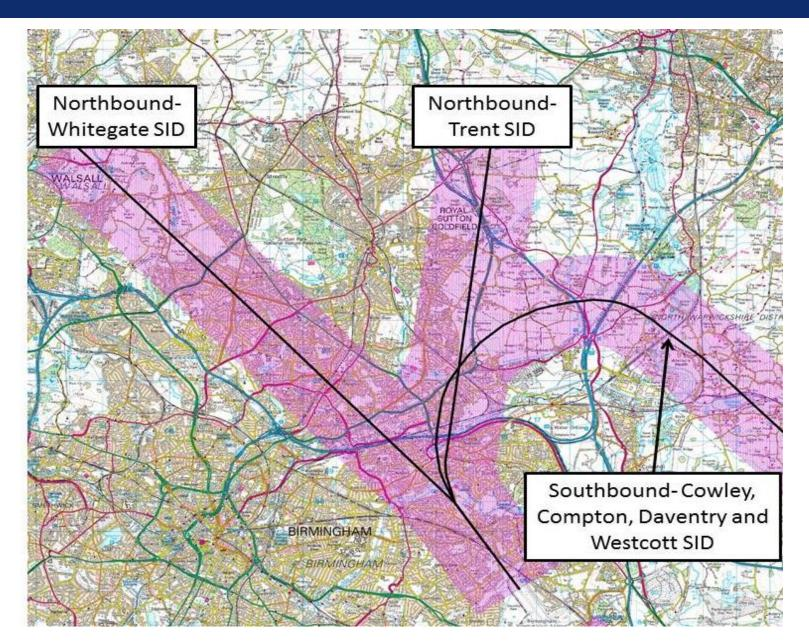
 69% off all 'off-track' aircraft were the B752 and DH8D aircraft

## **BAL** proposals for runway 15- Northbound Turn

 BAL intends to carry out redesign work to the northbound SIDs and conventional SIDs from runway 15 and any changes to the NPR will be in line with that process.

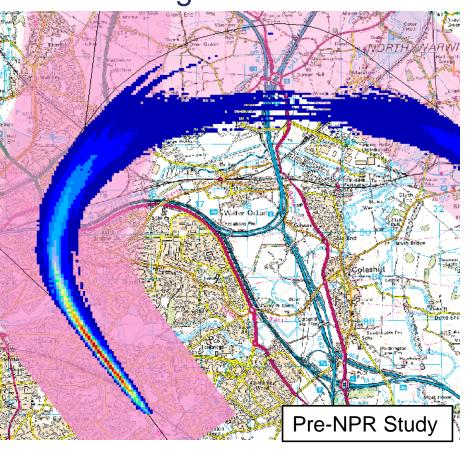
# **Background to Study**

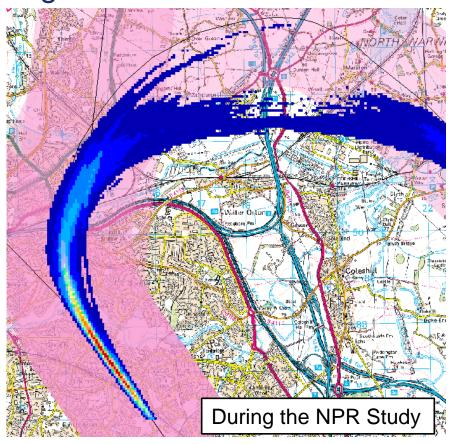
# Questions?



#### **Southbound Turn**

No change in the track over the ground was observed





#### **Southbound Turn**

Overall track-keeping performance for Southbound turn:

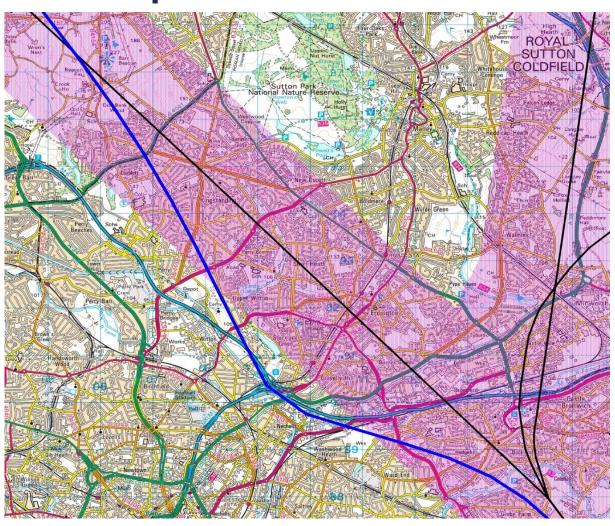
On-track at 4,000 feet	On-track at 3,000 feet		
69%	97%		

 There is a difference between the SID and the published NPR map for aircraft departing runway 33 on a southerly heading

### **Northbound Departures**

- No change in the track flown over the ground
- This is unsurprising given that aircraft are not given headings by Birmingham Airport ATC
- Identified that track-keeping performance on the Whitegate SID was 97% during the trial compared to 100% prior to the trial

# **Northbound Departures**



### **Northbound Departures**

Overall track-keeping performance:

On-track at 4,000 feet	On-track at 3,000 feet			
99%	100%			

- This is unsurprising given that aircraft are not given headings by Birmingham Airport ATC
- Acknowledged that there is a slight reduction in Track-keeping performance- required investigation

### **BAL** proposals

- BAL is required to implement RNAV SIDs for runway 33 due to the NATs VOR removal programme- due to commence in summer 2016.
- BAL will consider any amendments to the NPR in line with this process.

# Thank you!

